Making LOFAR Cycle data Public



07-01-2015 Wilfred Frieswijk frieswijk@astron.nl



data policy @

www.astron.nl/radio-observatory/observing-proposals/lofar-data-policy/lofar-data-policy

Summary

- ✓ All ILT observing and standard processing pipeline data remain property of the ILT. The ILT operates the LOFAR Archive; all ILT data (eventually) become public.
- √ The default ILT data proprietary period for the science of the proposers is 1 year.

LOFAR public data mechanism

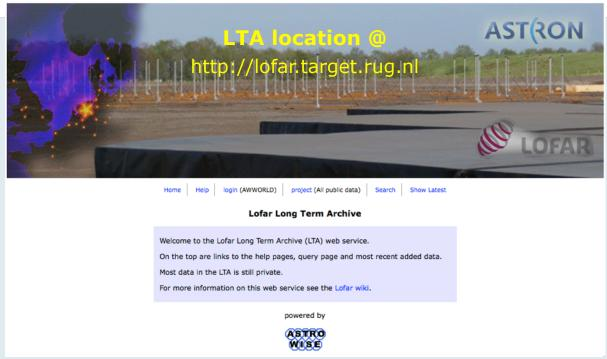


- How does it work?
 - ✓ projects have a release date
 - defined at project creation (visible in MoM and LTA)
 - date can be automatically updated following ingest actions
 - data becomes "public" when the release date expires
 - √ privileges determine the visibility of data
 - metadata is always visible for all users, including anonymous
 - URLs of "private" data are visible only for project members
 - URLs of "public" data are visible registered users
 - the visibility of the URL determines whether a file can be staged

Long Term Archive UI



AST(RON



• Updates:

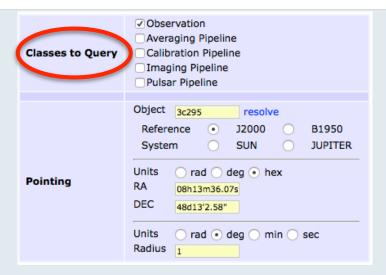
- search functionality
- show derived products
- data product filtering

Long Term Archive UI search functionality derived dataproducts filtering





1. query on observations



2. select and show pipelines



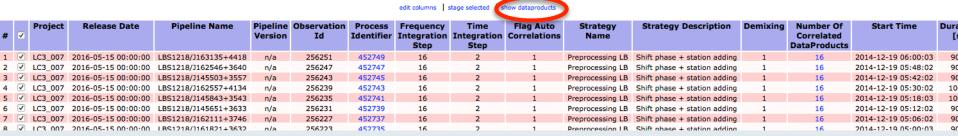
#		Project	Release Date	Creator	Privileges	Observation Id		Process Identifier	Process Identifier Name	Process Identifier Source	Observing Mode	
1		LC3_007	2016-05-15 00:00:00	AWTIER0	4	255159	SAS	452752	LBS1218/3C295/1/CO	MoM	Beam Observation	LBS1
2	✓	LC3_007	2016-05-15 00:00:00	AWTIER0	4	255155	SAS	452627	LBS1218/3C295/1/CO	MoM	Beam Observation	LBS1
3		LC3_007	2016-05-15 00:00:00	AWTIER0	4	255151	SAS	452502	LBS1218/3C295/1/CO	MoM	Beam Observation	LBS1
4	✓	LC3_007	2016-05-15 00:00:00	AWTIER0	4	255147	SAS	452377	LBS1218/3C295/1/CO	MoM	Beam Observation	LBS1
5		LC3_007	2016-05-15 00:00:00	AWTIER0	4	255143	SAS	452252	LBS1218/3C295/1/CO	MoM	Beam Observation	LBS1

Long Term Archive UI search functionality derived dataproducts filtering





3. select and show data products

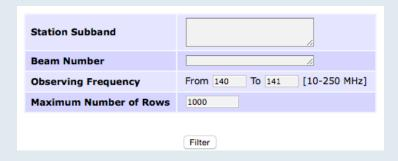


Averaging Pipeline (total 60) -

4. filter dataproducts

Interferometric Data (total 960)
edit columns | filter dataproducts

	Project	Release Date	Creator	Privileges	DataProduct	Target Name	Right	Declination	Central	Channel	Channels	Integration	Start Time	Duration	End Time	SubA
#					Identifier		Ascension	[degrees]	Frequency	Width [Hz]	Per	Interval		[s]		Poin
							[degrees]		[MHz]		Subband	[s]				Ident
1	LC3_007	2016-05-15 00:00:00	AWTIER0	4	13806487	J163135+441841	247.8963	44.3114	141.2109	48828.125000	4	2.00278	2014-12-18 09:04:00	180.0	2014-12-18 09:07:00	452
2	LC3_007	2016-05-15 00:00:00	AWTIER0	4	13806488	J163135+441841	247.8963	44.3114	141.4062	48828.125000	4	2.00278	2014-12-18 09:04:00	180.0	2014-12-18 09:07:00	452
3	LC3_007	2016-05-15 00:00:00	AWTIER0	4	13806489	J163135+441841	247.8963	44.3114	141.6016	48828.125000	4	2.00278	2014-12-18 09:04:00	180.0	2014-12-18 09:07:00	452
4	LC3_007	2016-05-15 00:00:00	AWTIER0	4	13806486	J163135+441841	247.8963	44.3114	141.0156	48828.125000	4	2.00278	2014-12-18 09:04:00	180.0	2014-12-18 09:07:00	452
5	LC3_007	2016-05-15 00:00:00	AWTIER0	4	13806485	J163135+441841	247.8963	44.3114	140.8203	48828.125000	4	2.00278	2014-12-18 09:04:00	180.0	2014-12-18 09:07:00	452
6	LC3 007	2016-05-15 00:00:00	AWTIEDO	4	13806478	1163135±441841	247 8963	44 3114	130 4531	48828 125000	4	2 00278	2014-12-18 00-04-00	180.0	2014-12-18 00-07-00	452



Final words



AST(RON

- timeline:
 - metadata visible from January 2015
 - first public data available on March 1, 2015
- questions?
 - * sciencesupport@astron.nl